



Design, Implementation and Simulation of a Cloud Computing System for Enhancing Real-time Video Services by using VANET and Onboard Navigation Systems

Karim HAMMOUDI ^{1,2}	Nabil AJAM ^{1,2}	Mohamed KASRAOUI ^{1,2}	Fadi DORNAIKA ^{3,4}
Karan RADHAKRISHNAN ^{2,*}	Karthik BANDI ^{2,*}	Qing CAI ^{2,*}	Sai LIU ^{2,*}
^{1.} IIS Laboratory, Research Institute for Embedded Electronics Systems, Rouen, France			
^{2.} Department of ICT, ESIGELEC School of Engineering, Rouen, France (*MS Students)			
³ Department of Computer Science and Artificial Intelligence, University of the Basque Country, San Sebastian, Spain			
⁴ IKERBASQUE, Basque Foundation for Science, Bilbao, Spain			

ABSTRACT

In this poster, we propose a design for novel and experimental cloud computing systems. The proposed system aims at enhancing computational, communicational and annalistic capabilities of road navigation services by merging several independent technologies, namely vision-based embedded navigation systems, prominent cloud computing systems and Vehicular Ad-hoc NETwork (VANET). This work presents our initial investigations by describing the design of the proposed system. The designed system has been simulated with various scenarios of video-based road services. Moreover, the associated architecture has been implemented on a small scale car prototype. The implemented architecture has been experimented in the case of a simulated road service to aid the police agency. The goal of this service is to recognize and track searched individuals and vehicles in a real-time monitoring system remotely connected to moving cars. The presented work demonstrates the potential of our system for efficiently enhancing and diversifying real-time video services in road environments.

plate

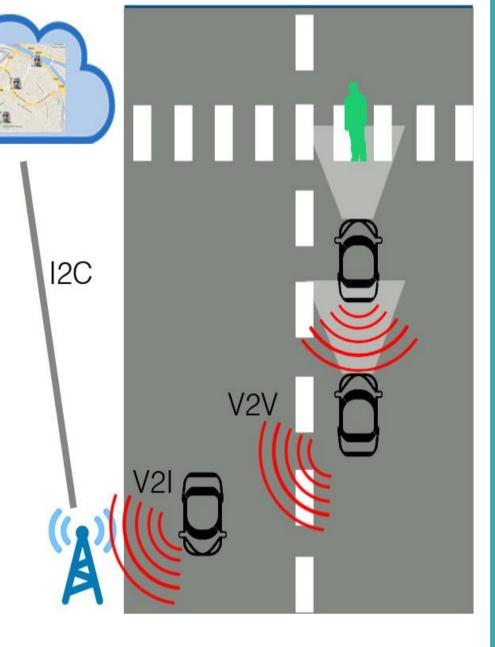
INTRODUCTION AND MOTIVATION

• To exploit the cameras integrated on vehicles for proposing new road services (e.g. police or parking services)

• To extend the computational capabilities of embedded systems by using cloud computing systems


• To mutualize the collected road information for enriching monitoring systems

• To process acquired road images on-the-fly for real-time video services



IV. SIMULATION AND EXPERIMENTAL RESULTS

Produced car prototype with associated embedded system

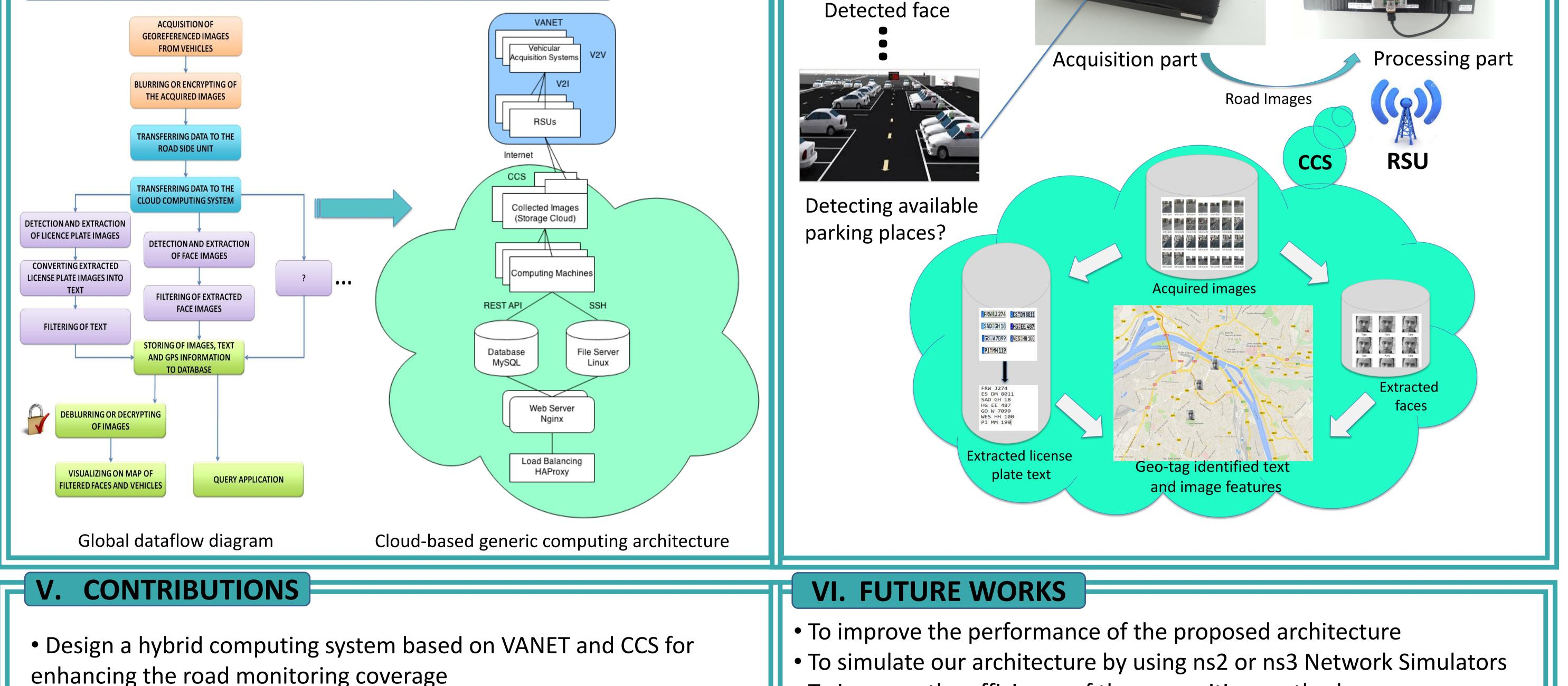




[1-3]

III. PROPOSED CLOUD COMPUTING SYSTEM

ROM VEHICLES



• To improve the efficiency of the recognition methods

• Development of an indoor vehicular monitoring simulator for experimenting real-time video services

• Simulation of new service ideas for smart cities and Intelligent Transportation Systems

- To transfer this embedded monitoring technology onto real vehicles
- To detect available parking places in collected road images
- To regulate the road traffic
- To study meteorological conditions for avoiding bad weather itineraries

VII. BIBLIOGRAPHY

[1] K. Hammoudi, F. Dornaika, B. Soheilian, B. Vallet, J. McDonald, N. Paparoditis. A Synergistic Approach for Recovering Occlusion-free Textured 3D Maps of Urban Facades from Heterogeneous Cartographic Data. In International Journal of Advanced Robotic Systems, Volume 10, 10p., 2013.

[2] K. Hammoudi, J. McDonald. Design, Implementation of an Experimental Multi-camera Imaging System for Terrestrial and Multi-purpose Mobile Mapping Platforms: A Study Case. In Applied Mechanics and Materials (journal), Volume 332, pp. 139-144, Trans Tech Publications, Switzerland, Selected papers from the International Conference on Optimization of the Robots, 2013.

[3] K. Hammoudi, F. Dornaika, B. Soheilian, B. Vallet, J. McDonald, N. Paparoditis. Recovering quasi-real occlusion-free textures for facade models by exploiting fusion of image and Laser street data and image inpainting. In Proc. IEEE International Workshop on Image Analysis for Multimedia Interactive Services (WIAMIS), Dublin, Ireland, May 2012.





This work is part of the SAVEMORE project (<u>http://www.savemore-project.eu</u>).

The SAVEMORE project has been selected in the context of the INTERREG IVA France (Channel) – England European cross-border co-operation programme, which is co-financed by the ERDF.



H A U T E Normandie